



Mill Creek MetroParks 7574 Columbiana-Canfield Rd.

Canfield, OH 44406 330.702.3000

For Bikeway assistance, contact the MetroParks Police at 330.740.7102

METROPARKS

millcreekmetroparks.org



MILL CREEK METROPARKS

MetroParks


Bikeway


YAOTZIH YAWJIAA figiT ot ___

Patrons of the **telegraph** Railroad Company, the rail line served as an

bankruptcies resulted in its eventual closing. on the Miles & Lisbon Branch. Subsequent 1950s, the passenger service was discontinued highway system resulted in the demise to the fair. Improvements to the on the line as transportation Canfield Fair depended

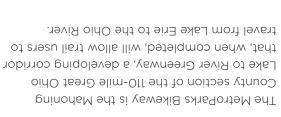
The tracks and ties were removed in 1989. of rail lines all across the country. By the late











Along the Way...

Leave your car behind and experience a wide variety of scenery as you reconnect with nature, the community's history, and each other. Enjoy the MetroParks Bikeway!

Mahoning Avenue **Trailhead**

The Mahoning Avenue Overpass was designed to resemble a historic railway trestle and mimics the architectural features found along the former Niles & Lisbon Branch of the Erie Lackawana Railroad Company. Funded in full thorugh the Federal Highway Administration, the overpass provides bikeway users safe crossing over Mahoning Avenue. Parking lot located on Harold St.

Kirk Road Trailhead

This award-winning trailhead provides a fifty-car parking lot, restrooms, water fountains, a picnic pavilion, and a location for educational and trailside activities. Funds to develop the depot-themed facility were provided by Eastgate Regional Council of Governments, Federal Highway Administration, and the Ohio Department of Natural Resources.

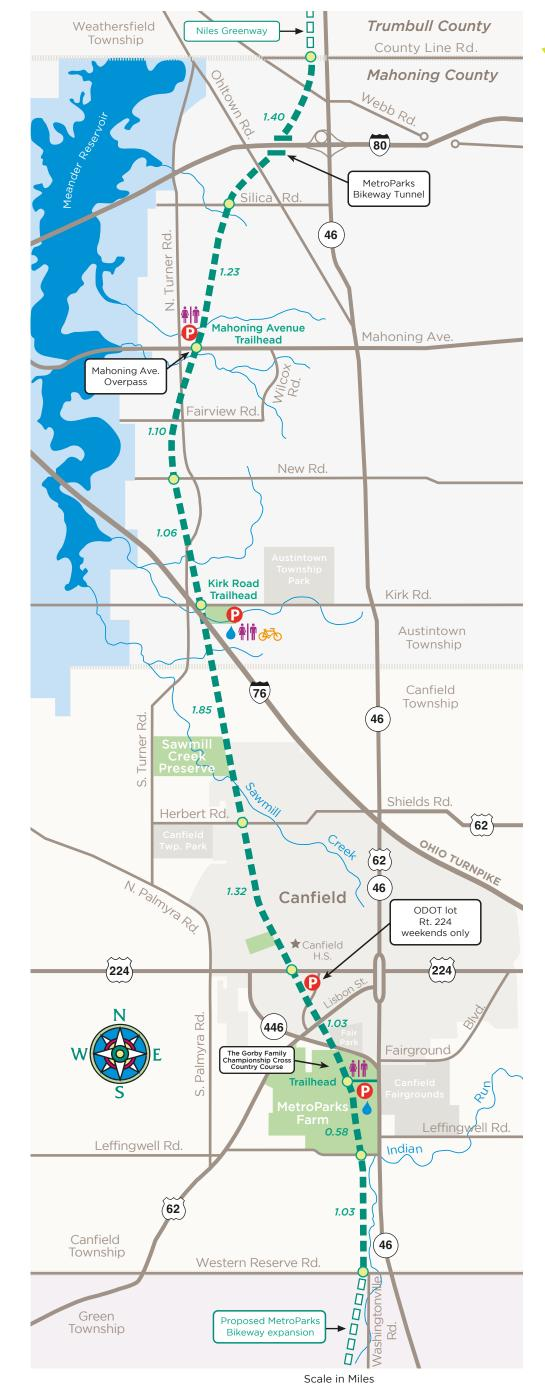
Sawmill Creek Preserve

Acquired through a grant from OEPA, the 154-acre forested preserve serves a critical function in the natural environment. The trees and shrubs filter and trap sediments from entering Sawmill Creek, a tributary to Meander Reservoir—the major source of drinking water for 300,000 residents. This forested stream ecosystem also provides a habitat for diverse species of wild and aquatic life.

MetroParks Farm Trailhead

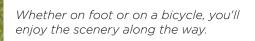
Located on Route 46 across from the Canfield Fairgrounds, the MetroParks Farm is a 405-acre educational, working farm. Classrooms, agricultural exhibits and displays, and an animal barn are part of the facility. McMahon Hall, a multipurpose hall, is available for year-round rental. Mill Creek MetroParks' Administrative Office is open at this location from 8 a.m.-4:30 p.m., Monday-Friday.

The trailhead at MetroParks Farm provides parking, water, restrooms, and access to the phenology garden, children's natural playground, and the Mindy Henning Memorial Trail, an approximately 2 mile hiking trail.





www.millcreekmetroparks.org



Trail Etiquette & Safety Tips

- All motorized vehicles, except those used to assist disabled persons, are prohibited.
- Please be courteous to other trail users. When in a group, do not block the trail.
- Stop at all intersections and use caution when crossing roadways.
- Pets must be on a leash at all times. Please clean up after vour pet.
- Stay to the right unless passing. Please let others know when you are
- Please do not litter. Help keep our bikeway beautiful.
- Do not trespass. Private property borders the trail.
- Bicyclists must yield to all other trail
- Stay safe and please wear a helmet when biking or skating.



A pathway to family fun for all ages!

Bikeway Hours

5 am - 10 pm

MetroParks Police 330.740.7102

The MetroParks Bikeway is regularly patrolled by the MetroParks Police and Bikeway volunteers.

Please contact the MetroParks Police if you are interested in the volunteer Bikeway Program.





2











The grade along the MetroParks Bikeway is typically very gentle. The lowest point of the Bikeway is at County Line Road (Trumbull County line). The Bikeway's grade increases to the highest point at Lisbon Street in Canfield for an elevation difference of 180 feet.

